

Collins Building York Residency Museum Collection





Dalgetty's Store

P1998\_196 York Residency Museum Collection






Post Office

P1998\_51b

York Residency Museum Collection






Edwards' Store

P2008\_407 York Residency Museum Collection





Council Chambers P1998\_21b York Residency Museum Collection





Mrs Pyke's Temperance Hotel

P1998\_163 York Residency Museum Collection





Cottage P1998\_094 York Residency Museum Collection





York State School P1998\_058 York Residency Museum Collection





York Railway Station

P1998.72

York Residency Museum Collection



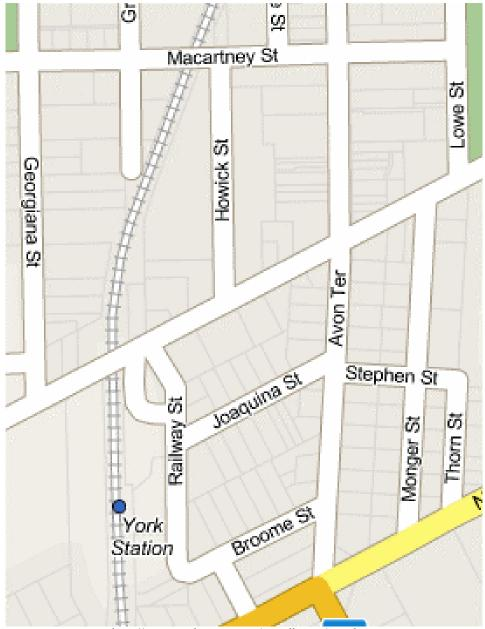


York Town Hall

#### **Local Area Study Suggested Use**

Cut up and issue photographs to individuals/groups of students or compile booklets. Students search the centre of town to locate the buildings in each photograph and record how they have changed or remained the same, suggesting reasons for their answers.

**Route:** Begin at the Town Hall, Avon Terrace, Macartney Street (three buildings are located just beyond the intersection of Avon Terrace and Macartney st), Howick Street, South Street (cross the railway track for a good view of the Railway Station), Railway Street then Joaquina Street to return to Avon Terrace.



http://www.yorkwa.com.au/grandhouse/map.htm

#### **Current building uses:**

Davies Building: now shops

Dalgetty's Store: now the York Motor Museum

Post Office: remains the Post Office

Edwards' Store: currently an IGA Supermarket

Council Chambers: now Barclay Books

Mrs Pyke's Temperance Hotel: now a shop and gallery

Cottage: currently the CWA building

York State School: now the York Health Hub Railway station: now a private residence

Town Hall: remains the town hall

#### Local Area Building Study

Name	Date

Location	Evidence of Continuity or Change
THE ARCADE.	

#### **Local Area Building Study**

Name	Date
INAITIE	Dale

Location	Evidence of Continuity or Change
MPPURE TIRPERME HOTEL	
THE PROPERTY OF THE PROPERTY O	